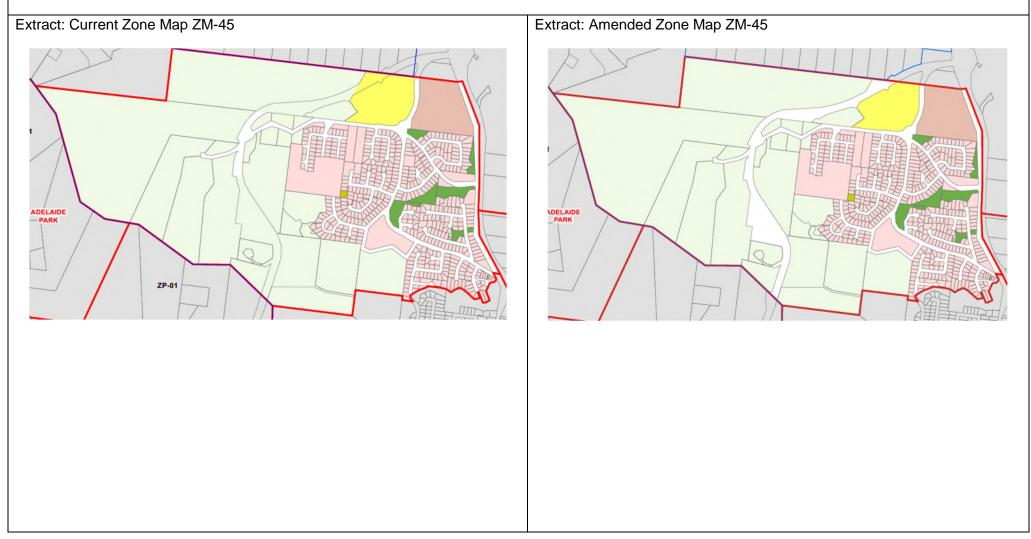
Summary of Package 3 Zone Map Major Amendments

Amendment Item 3.1

Amendment to Zone Map ZM-45 for the Locality of Pacific Heights. The change involves removing the Rural Zone and the Community Facilities zone from areas now located within the alignment of Panorama Drive.



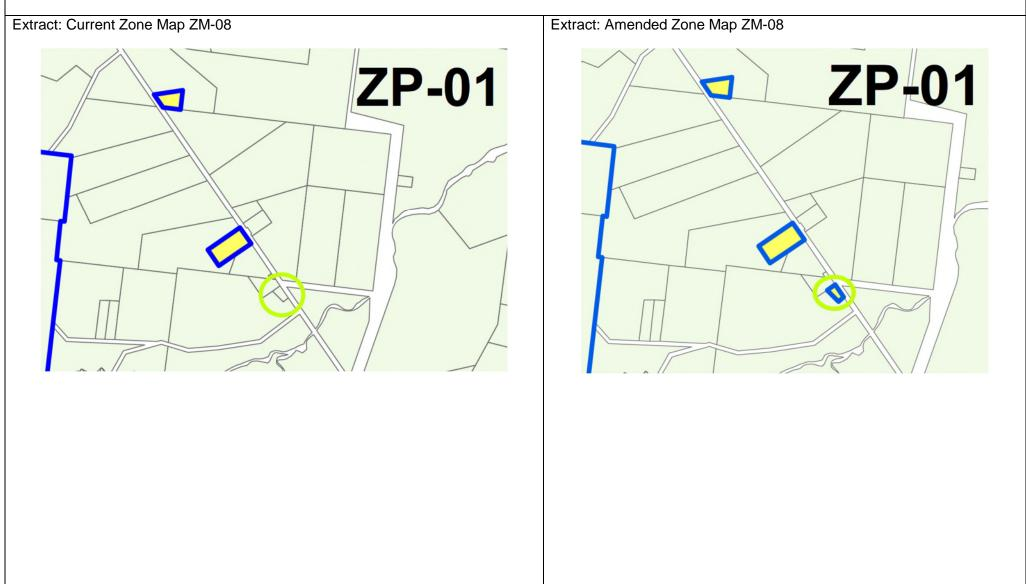
Amendment to Zone Map ZM-04 for the Locality of Barmaryee. The change involves allocation of Lot 40 on RP859982 to the Special Purpose Zone instead of the Community Facilities Zone.



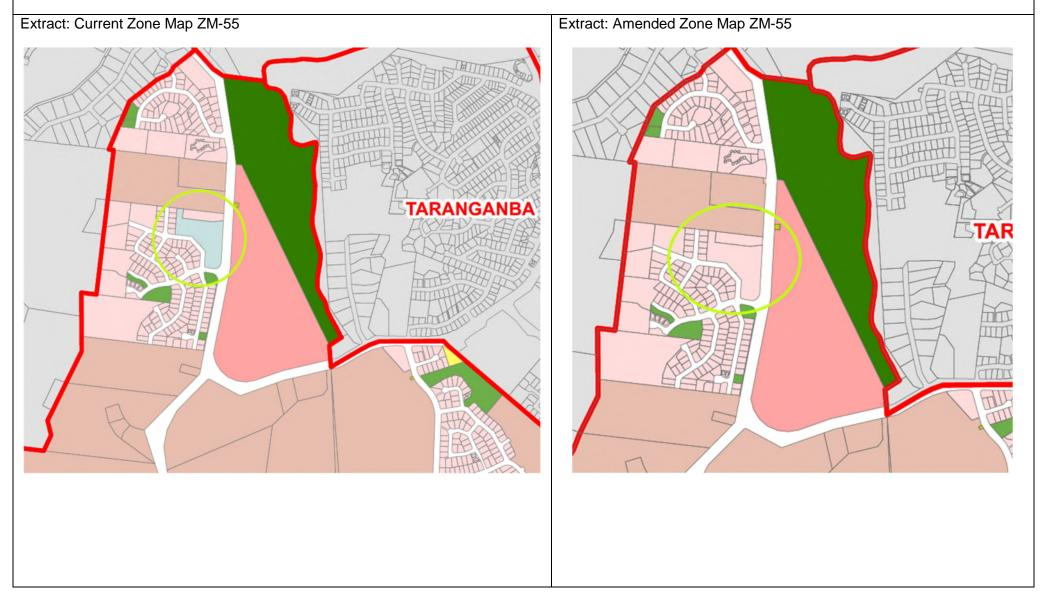
Amendment to Zone Map ZM-56 for the Locality of The Caves. The change involves allocation of Lot 2 on RP603000 to the Special Purpose Zone instead of the Community Facilities Zone.



Amendment to Zone Map ZM-08 for the Locality of Byfield. The change involves allocation of Lot 2 on RP862284 to the Community Facilities Zone instead of the Rural Zone. As a consequence of the zone change, the lot will be removed from the Capricorn Coast Rural Precinct which it currently is located within.



Amendment to Zone Map ZM-55 for the Locality of Taroomball. The change involves allocation of Lot 55 on SP203612 to the Low Density Residential Zone instead of the Neighbourhood Centre Zone.



The zones in the locality of Byfield are to be realigned with the most up to date cadastre. A small section of Community Facilities Zone (identified as Lot 19 on PS46) should be changed to the Rural Zone.



All zone maps are updated to show the current cadastre. Where the cadastre has shifted compared to the current zones, the zones are to be realigned with the new position of the cadastre boundaries.

All maps updated cadastre and alignment of zones to the cadstre.

Amendment Item 3.8

Amendment to Zone Map ZM-44-1 and ZM44-2 for the Locality of Ogmore. The change involves allocation of Lot 29 on MPH14441 and Lot 308 on O7501 to the Township Zone instead of the Limited Development Zone.



Amendment to Zone Map ZM-38 for the Locality of Mount Chalmers. The change involves allocation of Lot 23 on RP601901 (552 Sleipner Road) to the Rural Zone instead of the Limited Development Zone.



Amendment to Zone Map ZM-64 for the Locality of Yeppoon. The change involves allocation of Lot 1 on RP602464 (1 Ocean Circle) to the Low Density Residential Zone instead of the Medium Density Residential Zone.

