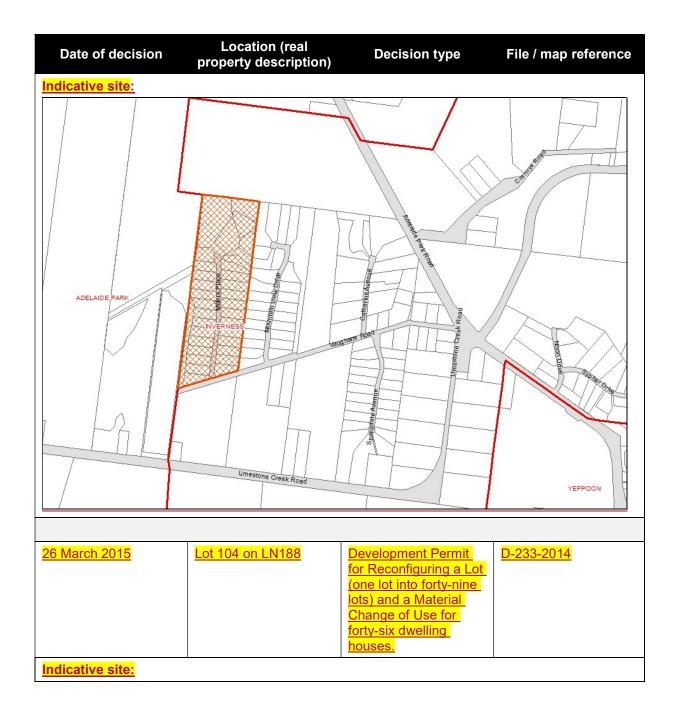
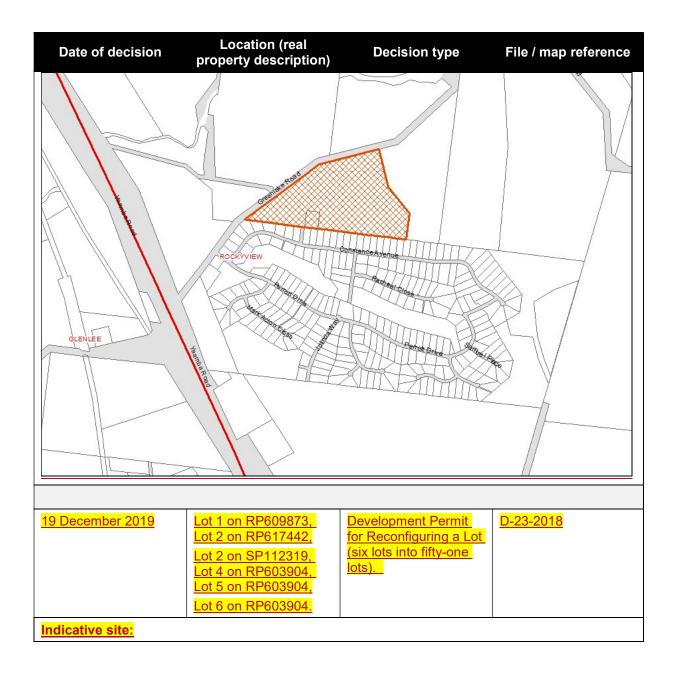
Schedule 8. Notations required under the *Planning Act* 2016

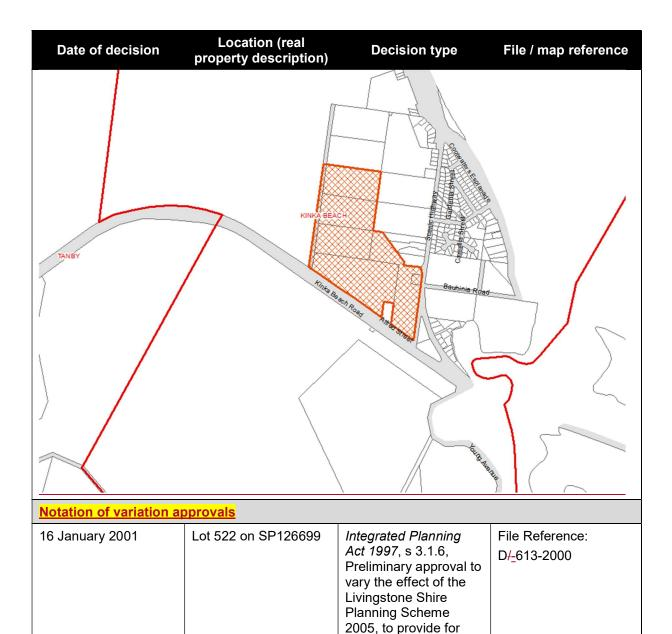
SC8.1. Notation of decisions affecting the planning scheme under section 89 of the Act

Table SC8.1.1—Notation of decisions under section 89 of the Act

Date of decision	Location (real property description)	Decision type	File / map reference
Notation of developme	nt approvals substantial	ly inconsistent with the	olanning scheme
5 December 2011	Lot 2 on RP616405	Development Permit for Reconfiguring a Lot (one lot into seventeen lots).	D-488-2007
Indicative site:	71		
buty Road	From Pot Relation		
28 July 2017	Lot 42 on RP603555	Development Permit for Reconfiguring a Lot (one lot into thirty lots) and Development Permit for a Material Change of Use for thirty dwelling houses (one house on each lot).	D-559-2013





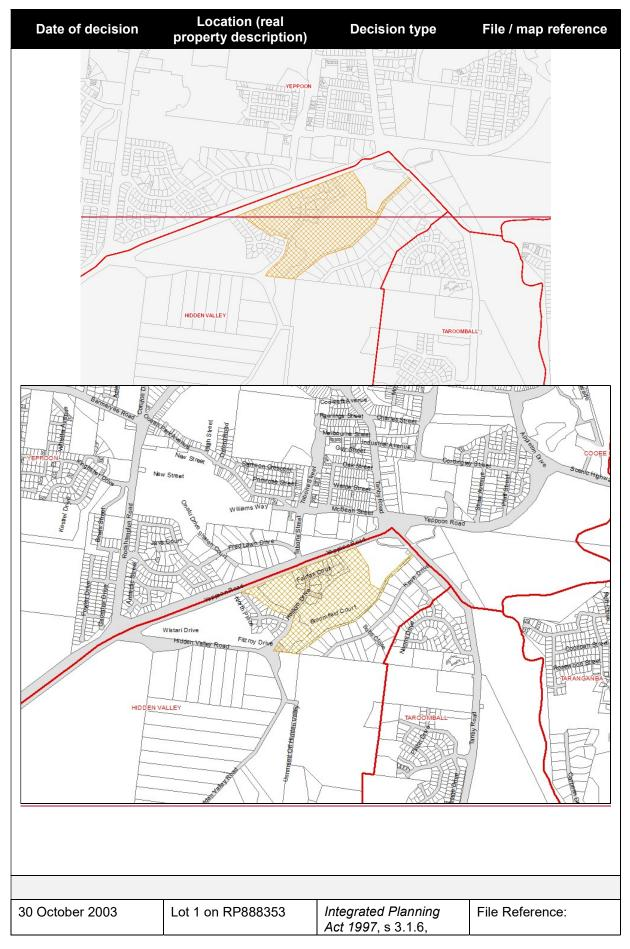


 The preliminary approval to vary the effect of the planning scheme provides for development generally in accordance with the Schlencker Surveying Pty Ltd Conceptual Development Layout Plan, Proposed Land Use Figure 2A and Plan No. 4600-18, subject to conditions of the preliminary approval.

use.

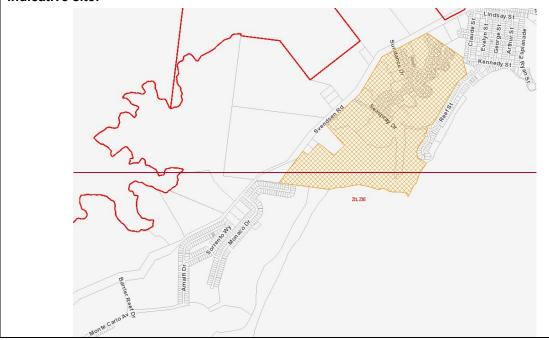
development being a material change of

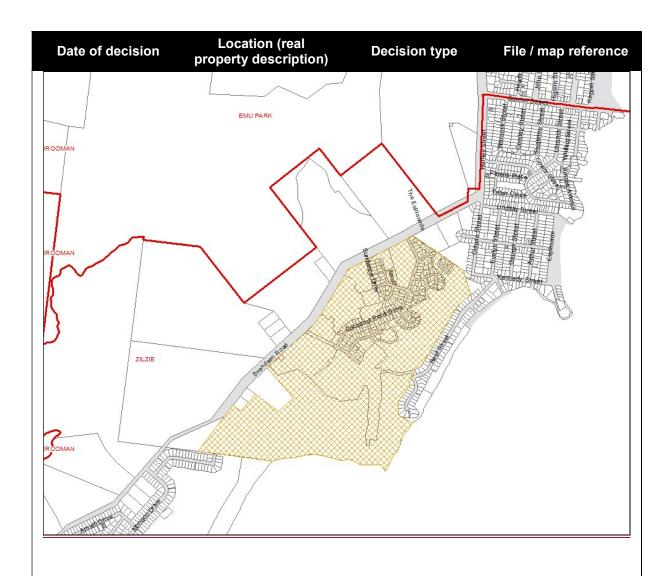
- The preliminary approval provides alternative assessment levels (code assessment) and assessment criteria at the site within various precincts for specific development.
- The preliminary approval generally provides for the development of a range of specified industry and business purposes.



Date of decision	Location (real property description)	Decision type	File / map reference
	Lot 1 on RP619243	Preliminary approval to vary the effect of the Livingstone Shire Planning Scheme 2005, to provide for development being a material change of use.	D <u>/</u> _460-2003

- The preliminary approval to vary the effect of the planning scheme provides for development generally in accordance with the Cocoanut Point Place Structure Map and the Cocoanut Point Place Code, subject to conditions of the preliminary approval.
- The Cocoanut Point Place Structure Map and the Cocoanut Point Place Code provide alternative assessment levels and assessment criteria at the site for specific development within various precincts.
- The Cocoanut Point Place Structure Map and the Cocoanut Point Place Code generally provide for the development of a mixture of low density residential development, medium density residential development, open space, recreation facilities, and a neighbourhood centre.





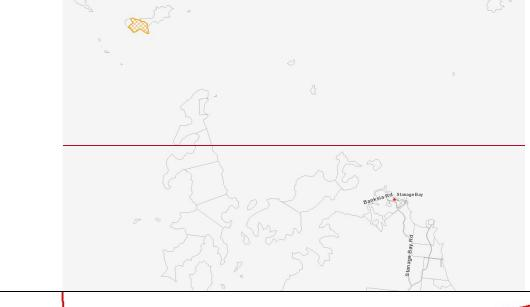
11 July 2012	Lot 14 on CP887447	Integrated Planning Act 1997, s 3.1.6, Preliminary approval to vary the effect of the Livingstone Shire Planning Scheme 2005, to provide for development being a	File Reference: D/_1796-2005
		material change of use	

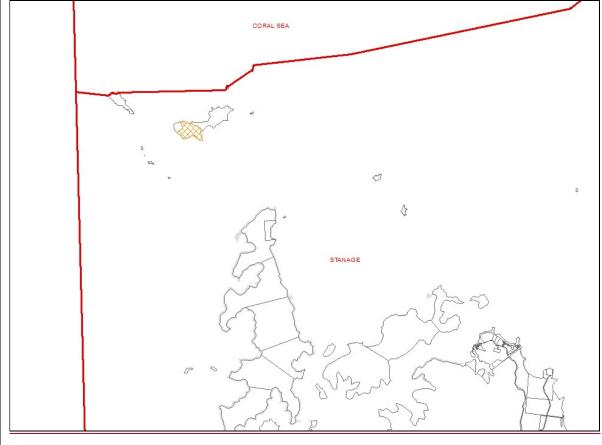
- The preliminary approval to vary the effect of the planning scheme provides for development generally in accordance with the approved structure plan, subject to conditions of the preliminary approval.
- The approved structure plan provides only a partial planning regime, and a condition of the preliminary approval is that the developer prepares an updated Comprehensive Master Plan

Date of decision Location (real property description) Decision type File / map reference

Document which is to be an independent document which varies the effect of the planning scheme by providing appropriate alternative assessment levels and assessment criteria for specific development.

• The preliminary approval generally provides for the development of multiple dwellings for tourists, a resort facility and staff accommodation, outdoor recreation areas, utilities areas, and an airfield.





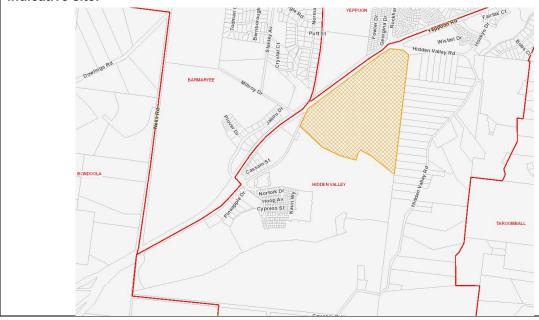
Date of decision	Location (real property description)	Decision type	File / map reference		
6 March 2007	Lot 7 on RP617669	Integrated Planning Act 1997, s 3.1.6, Preliminary approval to vary the effect of the Livingstone Shire Planning Scheme 2005, to provide for development being a material change of use.	D/ <u>-</u> 208-2006		
Description: The preliminary approval to vary the effect of the planning scheme provides for development generally in accordance with the approved plans, subject to conditions of the preliminary approval.					
 The preliminary approval provides alternative assessment levels and assessment criteria at the site for specific development. The preliminary approval generally provide for the development of a mixture of low density residential development that is consistent with the Residential zone (R1 Precinct) of the Livingstone Shire Planning Scheme 2005. 					

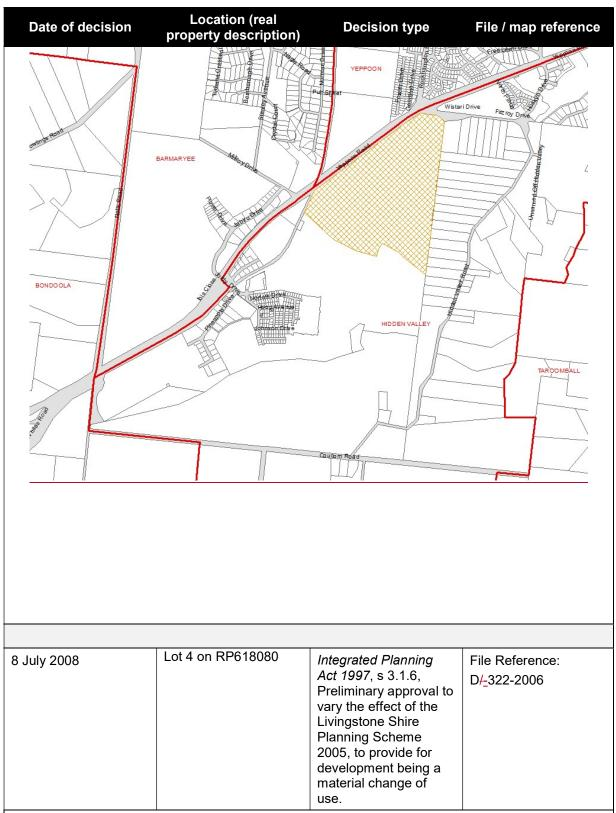


Date of decision	Location (real property description)	Decision type	File / map reference
22 July 2011	Lot 73 on SP209766	Integrated Planning Act 1997, s 3.1.6, Preliminary approval to vary the effect of the Livingstone Shire Planning Scheme 2005, to provide for development being a material change of use.	File Reference: D-218-2006

- The preliminary approval to vary the effect of the planning scheme provides for development generally in accordance with the approved land use plan, indicative lot layout plan and the Pineapple Patch Area 1 Code, subject to conditions of the preliminary approval.
- The approved land use plan, indicative lot layout plan and the Pineapple Patch Area 1 Code provide only a partial planning regime, and a condition of the preliminary approval is that the developer prepare an updated Comprehensive Master Plan Document which is to be an independent document which varies the effect of the planning scheme by providing appropriate alternative assessment levels and assessment criteria for specific development.
- The preliminary approval generally provides for the development of a range of defined residential uses (dwelling houses, dual occupancies, multiple dwellings, and a retirement village), a child care centre, outdoor sport and recreation, and a neighbourhood shopping centre.



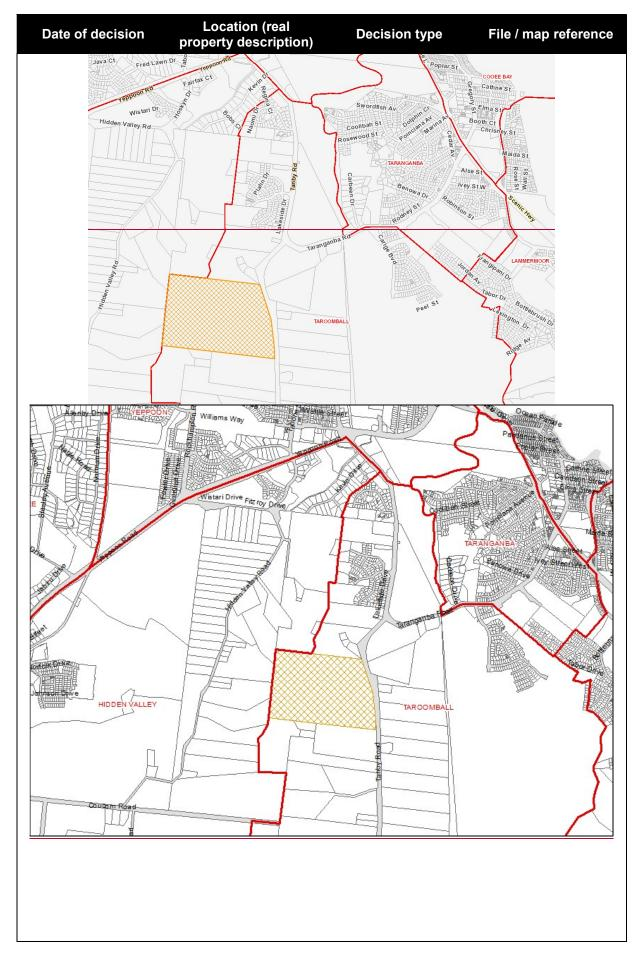




- The preliminary approval to vary the effect of the planning scheme provides for development generally in accordance with the approved plans and the Gateway Business and Industry Park Development Document, subject to conditions of the preliminary approval.
- The Gateway Business and Industry Park Development Document varies the effect of the planning scheme by providing alternative assessment levels and assessment criteria for specific development.

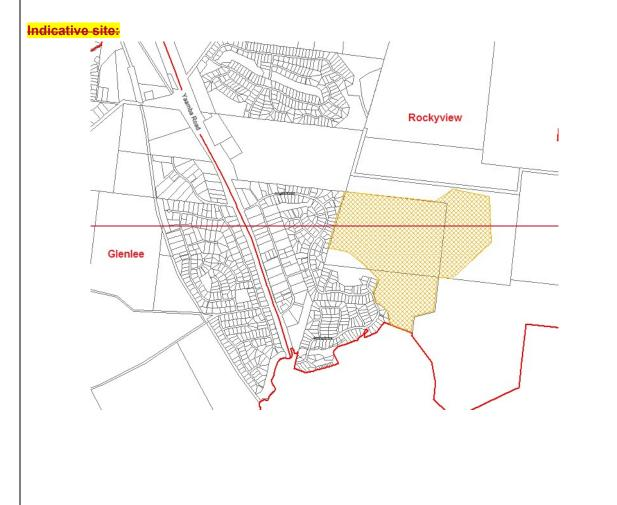
Location (real **Date of decision Decision type** File / map reference property description) The Gateway Business and Industry Park Development Document generally provides for the development of a range of defined industrial uses, business uses and other compatible uses. Indicative site: Hoop Av Wistari Drive BARMARYEE BONDOOLA HIDDEN VALLEY

	Date of decision	Location (real property description)	Decision type	File / map reference	
28	April 2009	Lot 3 on RP602596	Integrated Planning Act 1997, s 3.1.6, Preliminary approval to vary the effect of the Livingstone Shire Planning Scheme 2005, to provide for development being a material change of use.	File Reference: D/_245-2007	
De	scription:				
The preliminary approval to vary the effect of the planning scheme provides for development generally in accordance with the approved plans and the Tanby Road Local Plan, subject to conditions of the preliminary approval.					
•	 The Tanby Road Local Plan provides alternative assessment levels and assessment criteria at the site for specific development. 				
•					



Date of decision	Location (real property description)	Decision type	File / map reference
27 January 2010	Lot 976 on LIV40377 Lot 1752 on LIV40542 Lots 68 to 101 on SP247125	Integrated Planning Act 1997, s 3.1.6, Preliminary approval to vary the effect of the Livingstone Shire Planning Scheme 2005, to provide for development being a material change of use	File Reference: D/16-2008

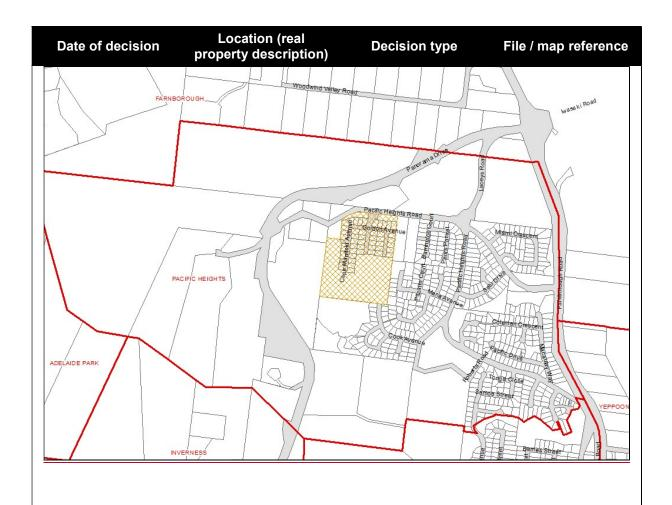
- The preliminary approval to vary the effect of the planning scheme provides for development generally in accordance with the approved plans, subject to conditions of the preliminary approval.
- The approved plans provides only a partial planning regime, and a condition of the preliminary approval is that the developer prepares an updated Comprehensive Master Plan Document which is to be an independent document which varies the effect of the planning scheme by providing appropriate alternative assessment levels and assessment criteria for specific development.
- The preliminary approval generally provides for the development of a housing estate that is consistent with the Park Residential Zone Code of the Livingstone Shire Planning Scheme 2005.



Date of decision	Location (real property description)	Decision type	File / map reference
28 September 2010	Lot 2 on RP 848858	Sustainable Planning Act 2009, s 242,	File Reference:
	Lot 2 on RP 848859	Preliminary approval to vary the effect of the Livingstone Shire Planning Scheme 2005, to provide for development being a material change of use.	-D <u>-</u> 97/ <u>-</u> 2010

- The preliminary approval to vary the effect of the planning scheme provides for development generally in accordance with the approved plans, subject to conditions of the preliminary approval.
- The approved plans and the Pacific Outlook Residential Area Master Plan Development Document vary the effect of the planning scheme by providing appropriate alternative assessment levels and assessment criteria for specific development.
- The preliminary approval generally provides for the development of a housing estate that is consistent with the Residential Zone Code and the Residential R1 Precinct of the Livingstone Shire Planning Scheme 2005.





8 November 2011	Lot 41 on RP 603555	Sustainable Planning Act 2009, s 242, Preliminary approval to vary the effect of the Livingstone Shire Planning Scheme 2005, to provide for development being a material change of use.	File Reference: D/_321-2010

- The preliminary approval to vary the effect of the planning scheme provides for development generally in accordance with the approved plans and the Mountain View Master Plan Development Document, subject to conditions of the preliminary approval.
- The Mountain View Master Plan Development Document varies the effect of the planning scheme by providing appropriate alternative assessment levels and assessment criteria for specific development.

Location (real **Date of decision Decision type** File / map reference property description) The Mountain View Master Plan Development Document generally provides for the development of a range of residential uses that are consistent with the Park Residential zone of the Livingstone Shire Planning Scheme 2005. Indicative site: Crannys Rd ughans Rd INVERNES Limestone Creek Rd Coughlan St ADELAIDE PARK

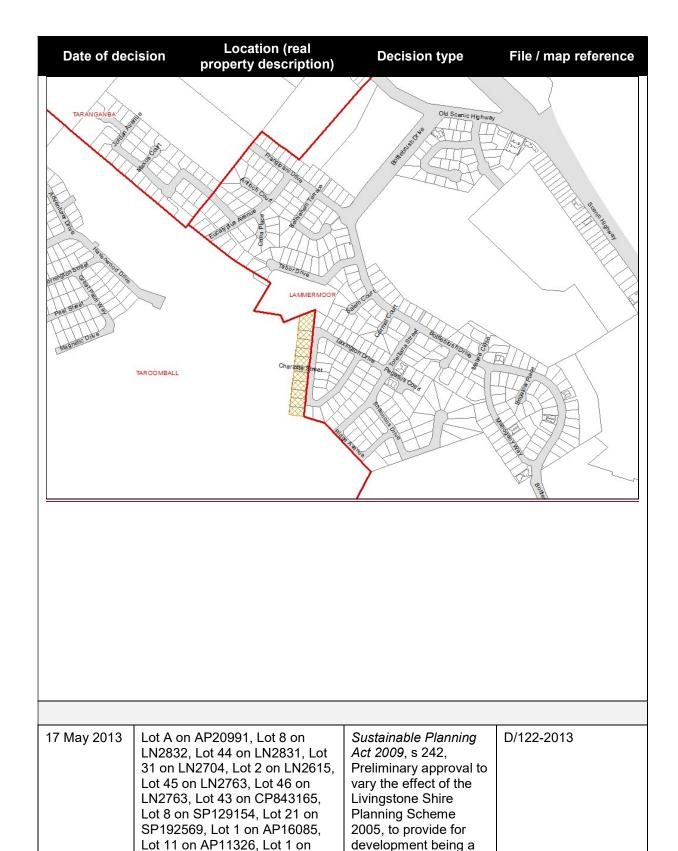
	Date of decision	Location (real property description)	Decision type	File / map reference		
7 N	March 2013	Lot 2 on SP163929 Lot 2 on RP848858 Lot 2 on RP848859	Sustainable Planning Act 2009, s 242, Preliminary approval to vary the effect of the Livingstone Shire Planning Scheme 2005, to provide for development being a material change of use.	File Reference: D/_467-2012		
Ge	eneral Description:					
•	The preliminary approval to vary the effect of the planning scheme provides for development generally in accordance with the approved plans, subject to conditions of the preliminary approval.					
•	 The approved plans provide only a partial planning regime, and a condition of the preliminary approval is that the developer prepares an updated Comprehensive Master Plan Document which is to be an independent document which varies the effect of the planning scheme by providing appropriate alternative assessment levels and assessment criteria for specific development. 					
•						



Date of decision	Location (real property description)	Decision type	File / map reference
31 January 2013	Lot 5001 on SP251424	Sustainable Planning Act 2009, s 242, Preliminary approval to vary the effect of the Livingstone Shire Planning Scheme 2005, to provide for development being a material change of use.	File Reference: D/ <u>-</u> 474-2012

- The preliminary approval to vary the effect of the planning scheme provides for development generally in accordance with the Lexington Drive (West) Master Plan Development Document, subject to conditions of the preliminary approval.
- The Lexington Drive (West) Master Plan Development Document is used as an approved reference document which contains alternative assessment levels and assessment criteria at the site for specific development.
- The Lexington Drive (West) Master Plan Development Document generally provides for the development of residential uses that are consistent with the Residential Zone (R1 Precinct) of the Livingstone Shire Planning Scheme 2005.





material change of

use.

AP2516, Lot A on AP2516, Lot A

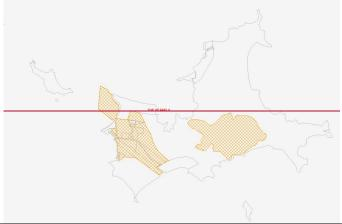
on AP5428, Lot A on AP5400,

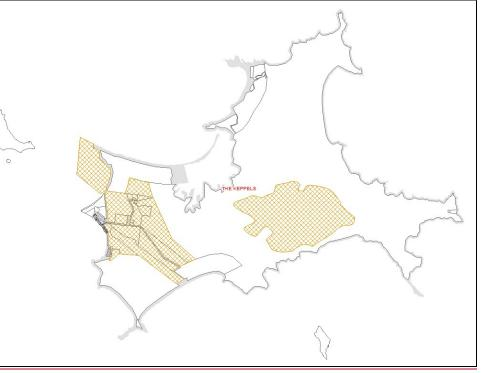
Unallocated State Land Below High Water Mark between Great

Volumetric PRC in Strata, Currently Dedicated Roads, Parish of Keppel, and

Date of decision	Location (real property description)	Decision type	File / map reference
Keppel Island and Emu Park			

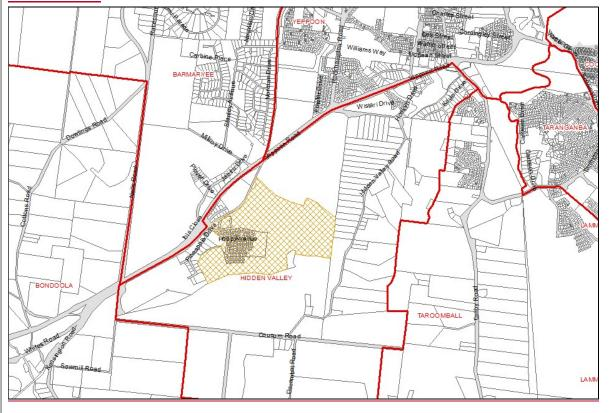
- The preliminary approval to vary the effect of the planning scheme provides for development generally in accordance with the approved plans and the Great Keppel Island Revitalisation Plan Plan of Development document, subject to conditions of the preliminary approval.
- The Great Keppel Island Revitalisation Plan Plan of Development document is used as an approved reference document which contains alternative assessment levels and assessment criteria at the site for specific development.
- The Great Keppel Island Revitalisation Plan Plan of Development document generally provides for the development of a range of tourist resort accommodation buildings, a golf course and associated uses, a marina and associated uses, shops, restaurants, a hotel and other tourist oriented uses, if located within identified precincts.





Date of decision	Location (real property description)	Decision type	File / map reference
19 November 2014	Lot 4001 on SP270244 Lot 4010 on SP267897	Sustainable Planning Act 2009, s 242, Preliminary approval to vary the effect of the Livingstone Shire Planning Scheme 2005, to provide for development being a material change of use.	File Reference: D/-169-2013

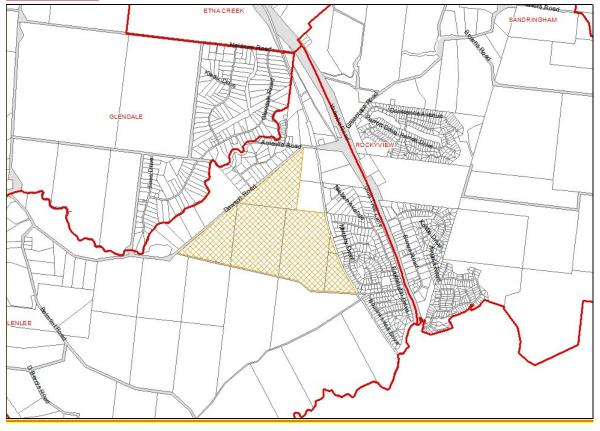
- The preliminary approval to vary the effect of the planning scheme provides for development generally in accordance with The Pines Local Plan, subject to conditions of the preliminary approval.
- The Pines Local Plan document is used as an approved reference document which contains alternative assessment levels and assessment criteria at the site for specific development.
- The Pines Local Plan document generally provides for the development of a range of residential uses (dwelling houses, dual occupancies, multiple dwellings, residential care facility, and retirement facility) and open space.



Date of decision	Location (real property description)	Decision type	File / map reference
20 November 2018	Lot 3 on RP601965, Lot 6 on RP601965, Lot 7 on RP601965, Lot 11 on SP196244, Lot 12 on SP196244, and Lot 19 on RP600698	Sustainable Planning Act 2009, s 242, Preliminary approval to vary the effect of the Livingstone Shire Planning Scheme 2005, to provide for development being a material change of use.	File Reference: D-35-2016

- The preliminary approval to vary the effect of the planning scheme provides for development generally in accordance with The Dawson Road South Local Plan (inclusive of the Preliminary Approval Plan and Release Sequence Plan), and subject to conditions of the preliminary approval.
- The Dawson Road South Local Plan document is used as an approved reference document which contains alternative assessment levels and assessment criteria at the site for specific development.
- The Dawson Road South Local Plan document generally provides for the development of dwelling houses in an estate having a rural residential character and amenity (with lots sizes predomonantly equal to or greater than 4000 square metres), a neighbourhood centre precinct, and open space.

Indicative site:



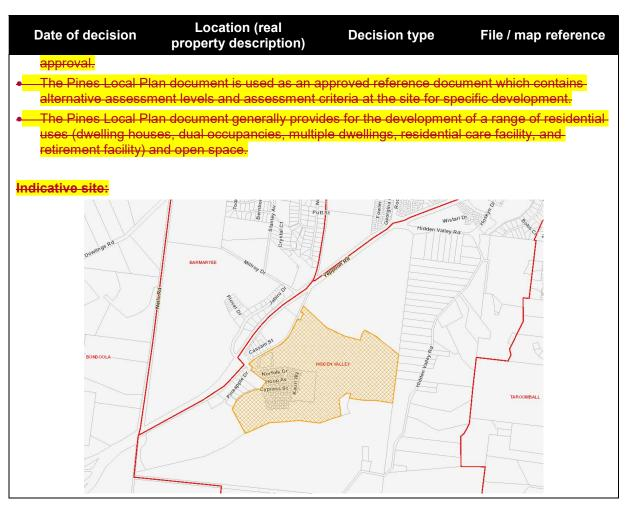
Notation of decisions agreeing to a superseded planning scheme request for a superseded

Date of decision	Location (real property description)	Decision type	File / map reference
planning scheme to ap	pply to the carrying out of	<mark>f particular development</mark>	
12 June 2018	Lot 2 on RP618706	Council agrees to apply a superseded planning scheme (Livingstone Shire Planning Scheme 2005, reprint 7) to the carrying out of development that was accepted development for a Dwelling house (extensions).	D-75-2018
5 September 2018	Lot 25 on RP602805	Council agrees to apply a superseded planning scheme (Livingstone Shire Planning Scheme 2005, reprint 7) to the carrying out of development that was accepted development for building work regulated by the planning scheme for an extension to an existing Dwelling house.	D-151-2018
9 October 2018	Lot 2 on SP197896	Council agrees to apply a superseded planning scheme (Livingstone Shire Planning Scheme 2005, reprint 7) to the carrying out of development that was accepted development for a Superseded Scheme for an extension to an existing Dwelling house.	D-153-2018
5 October 2018	Lot 2 on RP611715	Council agrees to accept, assess and decide the development application under the superseded planning scheme (Livingstone Shire Planning Scheme 2005, reprint 7) for Reconfiguring a Lot (one lot into three lots and access and services easement).	D-166-2018

Date of decision	Location (real property description)	Decision type	File / map reference
6 February 2019	Lot 100 on SP280113 and Lot 1 on SP289213	Council agrees to accept, assess and decide a development application under the superseded planning scheme (Livingstone Shire Planning Scheme 2005, reprint 7) for a Development Permit for Reconfiguring a Lot (two lots into six lots) and access easements.	D-266-2018
17 May 2019	Lot 1 on RP 615707 and Lot 6 on RP907117	Council agrees to accept, assess and decide a development application under the superseded planning scheme (Livingstone Shire Planning Scheme 2005, reprint 7) for a Development Permit for Reconfiguring a Lot (two lots into ten lots).	D-277-2018
19 December 2018	Lot 23 on MC602, Lot 3 on ROP178, Lot 3 on RP801346 and Lot 4 on ROP192	Council agrees to accept, assess and decide the development application under the superseded planning scheme (Livingstone Shire Planning Scheme 2005, reprint 7) for Reconfiguring a Lot (lease agreement and access easements).	D-278-2018
8 May 2019	Lot 2 on RP604466	Council, pursuant to section 29(4)(a) of the Planning Act 2016, agrees to accept, assess and decide the development application for Reconfiguring a lot (one lot into two lots) under a superseded planning scheme (Livingstone Shire Planning Scheme 2005, reprint 7).	D-81-2019
18 April 2019	Lot 98 on LN1999	Council agrees to apply a superseded	D-84-2019

Date of decision	Location (real property description)	Decision type	File / map reference
		planning scheme (Livingstone Shire Planning Scheme 2005, reprint 7) to the carrying out of development that was accepted development for a Superseded scheme request for a Material Change of Use for a Local Utility (Art Gallery).	
17 May 2019	Lot 117 on RP883354	Council agrees to accept, assess and decide a development application under the superseded planning scheme (Livingstone Shire Planning Scheme 2005, reprint 7) for a Development Permit for a Dwelling house.	D-95-2019
23 May 2019	Lot 77 on RP602147, Lot 66 on RP602148 and Lot 67 on RP602148	Council agrees to accept, assess and decide a development application for a Development Permit for Reconfiguring a Lot (three lots into seventy-two lots) against a superseded planning scheme (Livingstone Shire Planning Scheme 2005, reprint 7).	D-97-2019
24 May 2019	Lot 2 on RP601732, Lot 8 and 9 on SP280136, Lot 1 and 3 on RP600691 and Lot 12 on CP905040	Council, pursuant to section 29(4)(a) of the Planning Act 2016, agrees to accept, assess and decide the development application for a Material Change of Use for Multiple dwelling units, shops and restaurants under a superseded planning scheme (Livingstone Shire Planning Scheme 2005, reprint 7).	D-98-2019

The preliminary approval to vary the effect of the planning scheme provides for developmentgenerally in accordance with The Pines Local Plan, subject to conditions of the preliminary



Editor's note—This schedule must includes details of:

- development approvals that are substantially inconsistent with the planning scheme;
- variation approvals; and
- decisions agreeing to a superseded planning scheme request to forapply to a superseded scheme to apply to a particular development.

Editor's note—The <u>development approvals that are substantially inconsistent with the planning scheme and the variation</u> approvals identified in this schedule may or may not be within their currency period. The date of decision may not represent the date when the approval takes effect.

Editor's note—The description of the variation approvals and the indicative site maps in this schedule are for guidance purposes only, and they may not represent the full extent of these variation approvals. A copy of the variation approval which includes approved plans, approved documents, and any specific conditions should be obtained prior to undertaking development or making investment decisions in these areas.

SC8.2. Notation of resolution(s) under Chapter 4, Part 2, Division 2 of the Act

Table SC8.2.1—Notation of resolutions under Chapter 4, Part 2, Division 2 of the Act

Date of resolution	Date of effect	Details	Contact information
22 November 2011	3 January 2012	RRC AICR No. 1	The adopted infrastructure charges resolution can be downloaded from Council's internet website here: https://www.livingstone.qld.gov.au/353/Adopted-Infrastructure-Charges. Enquiries regarding the Adopted Infrastructure
			Charges Resolution can be made to Council at DevelopmentApplication@livingstone.qld.gov.au.The

			adopted infrastructure charges resolution can be-
			downloaded from Council's internet website here: .
			Enquiries regarding the Adopted Infrastructure Charges Resolution can be made to Council at DevelopmentApplication@livingstone.qld.gov.au.
12 December 2012	2 January 2013	RRC AICR No. 2	The adopted infrastructure charges resolution can be downloaded from Council's internet website here: https://www.livingstone.qld.gov.au/353/Adopted-Infrastructure-Charges.
			Enquiries regarding the Adopted Infrastructure Charges Resolution can be made to Council at DevelopmentApplication@livingstone.qld.gov.au.The adopted infrastructure charges resolution can be downloaded from Council's internet website here:.
			Enquiries regarding the Adopted Infrastructure-Charges Resolution can be made to Council at DevelopmentApplication@livingstone.qld.gov.au.
8 July 2014	18 July 2014	LSC AICR No. 1	The adopted infrastructure charges resolution can be downloaded from Council's internet website here: https://www.livingstone.qld.gov.au/353/Adopted-Infrastructure-Charges.
			Enquiries regarding the Adopted Infrastructure Charges Resolution can be made to Council at DevelopmentApplication@livingstone.qld.gov.au.The adopted infrastructure charges resolution can be downloaded from Council's internet website here:.
			Enquiries regarding the Adopted Infrastructure Charges Resolution can be made to Council at DevelopmentApplication@livingstone.qld.gov.au.
23 June 2015	30 June 2015	LSC AICR No. 2	The adopted infrastructure charges resolution can be downloaded from Council's internet website here: https://www.livingstone.qld.gov.au/353/Adopted-Infrastructure-Charges.
			Enquiries regarding the Adopted Infrastructure Charges Resolution can be made to Council at DevelopmentApplication@livingstone.qld.gov.au.The adopted infrastructure charges resolution can be downloaded from Council's internet website here:.
			Enquiries regarding the Adopted Infrastructure Charges Resolution can be made to Council at DevelopmentApplication@livingstone.qld.gov.au.
12 December 2017	29 January 2018	LSC AICR No. 3	The adopted infrastructure charges resolution can be downloaded from Council's internet website here: https://www.livingstone.qld.gov.au/353/Adopted-Infrastructure-Charges.
			Enquiries regarding the Adopted Infrastructure

		Charges Resolution can be made to Council at DevelopmentApplication@livingstone.qld.gov.au.
 11 November 2019	LSC AICR No. 4	The adopted infrastructure charges resolution can be downloaded from Council's internet website here: https://www.livingstone.qld.gov.au/353/Adopted-Infrastructure-Charges. Enquiries regarding the Adopted Infrastructure Charges Resolution can be made to Council at DevelopmentApplication@livingstone.qld.gov.au.

Editor's note—This schedule must provide information about the adopted infrastructure charges for the local government and where a copy of the adopted charges can be obtained, including a link to the local government website where a copy of the infrastructure charges resolution can be viewed or downloaded in accordance with the requirements of section 117(1)(a) of the Act.